

RISE: Localizing the Goals in SC

Advancing Resilience, Innovation,

Sustainability and Education

in Georgetown County and throughout SC













Our 3 pillars

- Community Engaged Research
- Youth Corps Paid Internship Program
- SDG Study in SC

Regional Centres of Expertise on Education for Sustainable Development









17 PARTNERSHIPS FOR THE GOALS **Murrells Inlet Systems Approach** 88 9 NOUSTRY INNOVATION AND INFRASTRUCTURE 8 DECENT WORK AND ECONOMIC GROWTH 12 RESPONSBUE CONSUMPTION AND PRODUCTION **ECONOMY** 3 GOOD HEALTH 16 PEACE, JUSTICE AND STRONG **PEOPLE** 13 CLIMATE 6 CLEAN WATER AND SANITATION 15 LIFE ON LAND 14 LIFE BELOW WATER **NATURE** PLANETARY BOUNDARIES Shellfish/Oysters **Resilient Building** Freshwater Use Water Quality Lack of **Pollution** Resilience Plan **FEMA** Flooding/Salt Mass Wetland Greenhouse Intrusion Tourism Development Gas **Mitigation Plan Biodiversity Loss** = Danger Zone =Warning Zone =Safe Zone

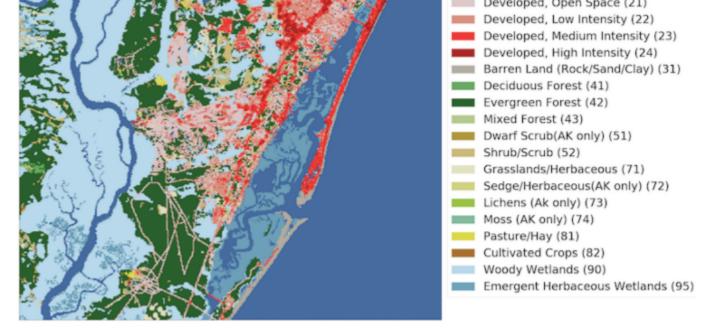
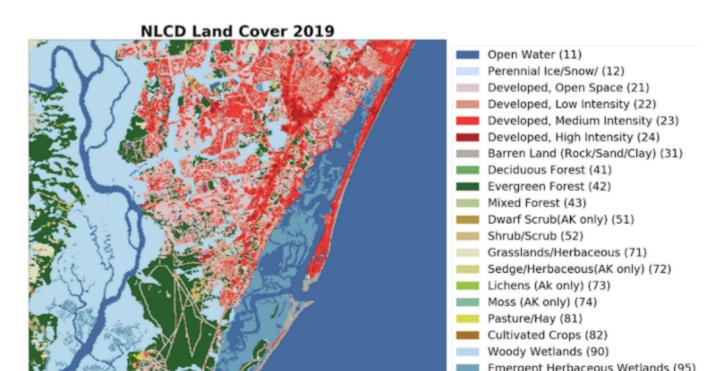


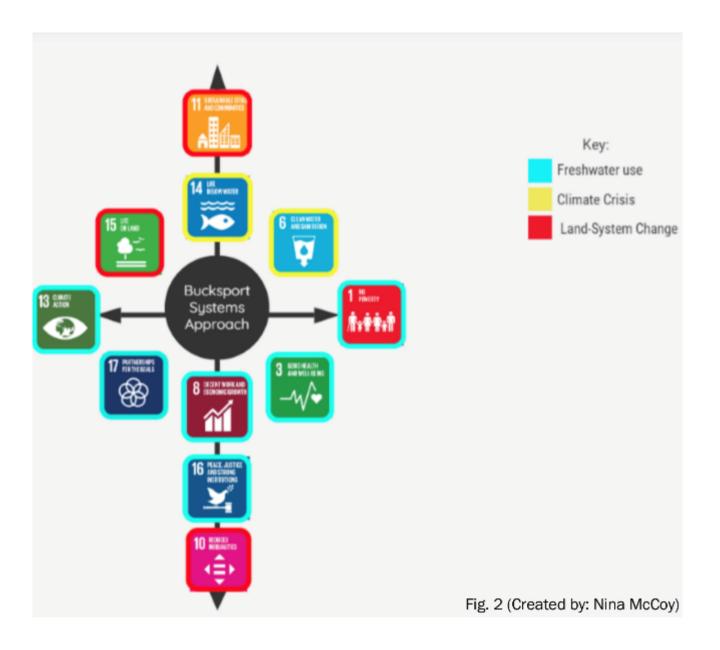
Figure 4. Murrells Inlet: Even Closer NLCD Land Cover 2001 (Golland, 2021).



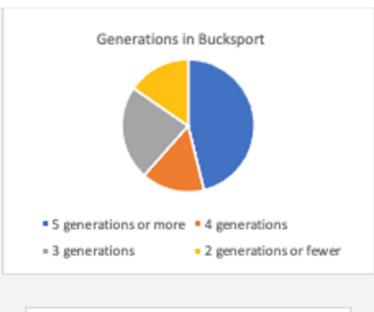
Bucksport and the Sustainable Development Goals

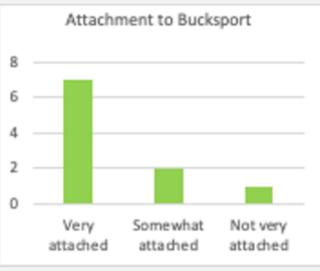
TAKIAH ANDERSON,
CATE BAUER,
KALINA FAULKS,
MAX HALL, JAIRAN
PARKER, KATEY
ZIMMERMAN

SDG Framework



Why is Bucksport Special?









- Changes in forest cover
- Endangered species
 - swallowed tailed kites, redcockaded woodpeckers
- Soils

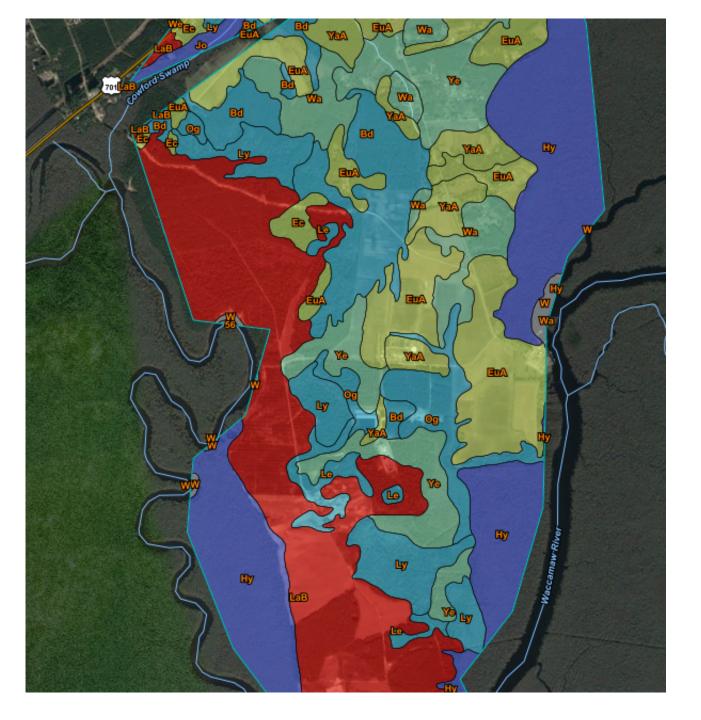
15.2 seeks to End Deforestation and Restore Degraded Forests 15.9 encourages Integrating Ecosystem and Biodiversity in Government Planning



Deforested Area in Bucksport

Google Earth Plus

1.21 square miles of deforested area, 30% of total land area



Soils

- Excessively drained
- Somewhat excessively drained
- Well drained
- Moderately well drained
- Somewhat poorly drained
- Poorly drained
- Very poorly drained
- Subaqueous

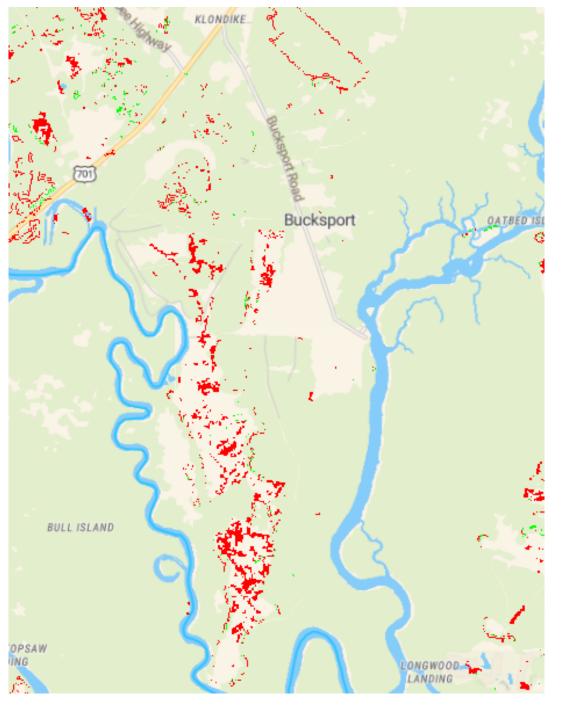


Horry County has lost over 5.32% of its total wetland area since 1996. 74.75 square miles of Palustrine forested wetlands were lost.

Waccamaw Wildlife Refuge is home to "striped bass, American shad, blueback herring, and two endangered sturgeon species are among migratory fish species that live part of their lives in saltwater and swim up rivers to spawn"

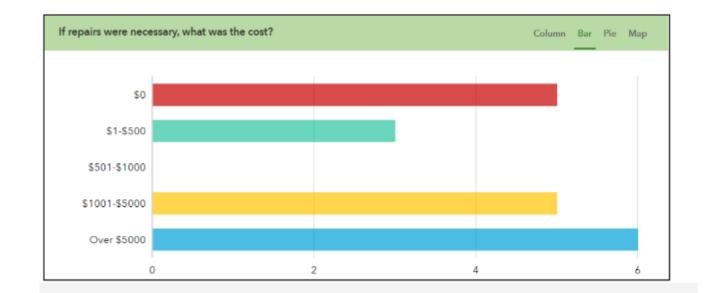
14.2 - Protect and Restore Ecosystems

14.7 looks at ways to Increase the Economic Benefits from Sustainable use of Marine Resources



Wetland Losses in Bucksport

Map provided by NOAA 1996-2016



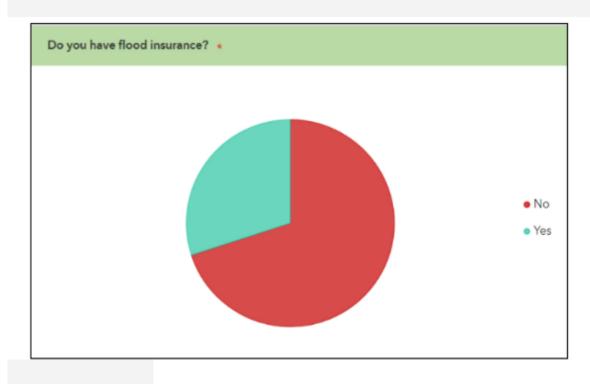


Fig. 18 (Made using ArcGIS Survey 123)



Fig. 19 (Made using ArcGIS Survey 123)

Another important trend in the results to analyze is the timeline for flooding experienced by residents. Twelve out of twenty people said that they were impacted by flooding after 2015. It would be beneficial to figure out what major changes to the landscape and infrastructure occurred during that turning point.

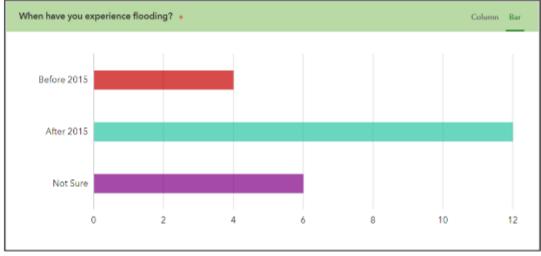
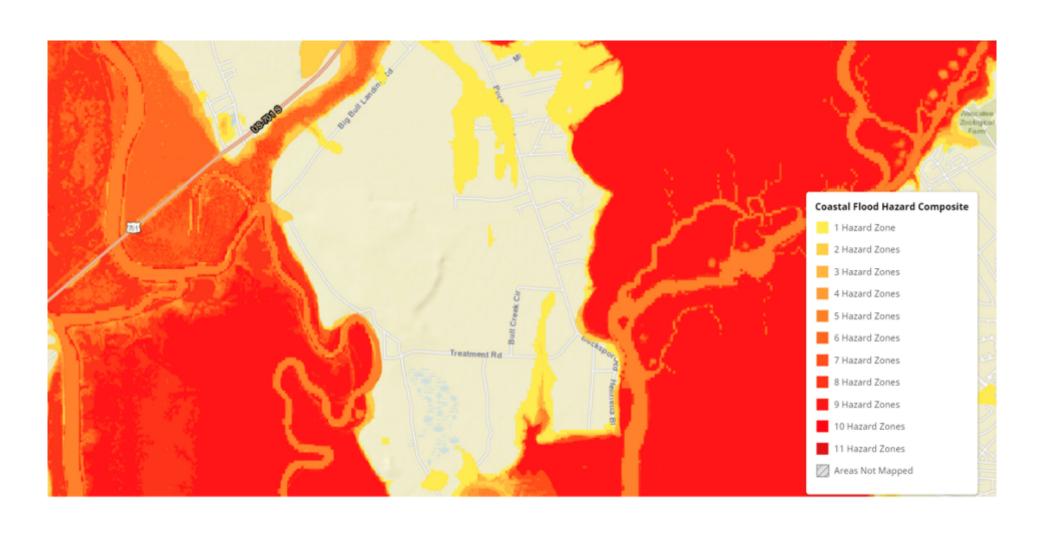



Fig. 20 (Made using ArcGIS Survey 123)

NOAA Flood Hazard Maps



Flooding Frequency in Last 5 years

- Green = 1 flooding event in 5 years
- Yellow= 2 events in 5 years
- Blue= 3 events in 5 years
- Red = 4 + events in 5 years



Outcomes of both projects

Bucksport

- Coalition
- NFWF \$250,000 grant
- ARP \$65,000
- Google Digital Grant \$50,000
- Sustain Coastal \$9,000

Murrells Inlet

- Our Marsh Counts
- Sea Grant Consortium \$200,000



YOUTH CORPS SPRING AND SUMMER 2022





Georgetown RISE Youth Corps

• Presentations August 2022



Some takeaways and data

- 17 interns in the spring
- 20 interns in the summer
- 43% minority group in the spring
- 28% minority group in the summer
- Majority are juniors and seniors
- About 50% are from SC and the majority say they would live and work in Georgetown County if they had the opportunity
- 30-40% were offered employment
- Many discovered the beauty of Georgetown county, per the comments












Differentiating Experiences and Opportunities!

- Mentoring
- Leadership Development
- Excursions
- History
- Service Learning
- Formal Learning
- Informal Learning
- Research
- Personal Development
- Professional Development



Remote Work and Sustainability

United Nations Youth Corps Intern: Sandra Ataalla







Related Sustainable Development Goals

SDG GOAL EIGHT

➤ Remote work by allowing flexible work schedules, lower fuel emissions, less building space, and less utility usage, which affects the economy positively

SDG GOAL NINE

Innovation is actively implemented while supplying the federal government's IT needs. This, in turn, fosters innovation by allowing the government to have the right equipment to grow

SDG GOAL SEVENTEEN

Remote work allows inclusivity for different minds, ideas, and approaches to come together











A Culturally Embedded STEM Education Curricula: Flood Resilience in Georgetown, SC

SDG Mapping Spring 2022

		1 Mari Meritin	2 HHE (((3 SOSSHEATH AND WILL BEING	4 BURTON	5 EKER FUALITY	6 AUGMANTS	7 APPROADE AND CLAMBERTY	8 ISSUE GOVERN	9 IEUREINEGIN	10 MONOTO	11 SEMPLETONS HARDWARDES	12 EFFERENCE CINCOPTION MEPRILICION	13 amair	14 BECOMMENT	15 thue	16 MAE JETHE MANSBOOK MEANING MEANING	17 AMENDESIES SETTE STATE
Name:		/UNIT TOU		-w √		¥	¥	346	111				w)	<u> </u>		89
Anderson	WRCOG																	
Campbell	Georgetown Chamber of Commerce																	
Devlin	Coastal Media Services																	
Hall	Coastal Observer																	
Kerns	Tidelands Health - Administration																	
Morgan	SC Maritime Musuem																	
O'Hara	GT Planning Office																	
Ownby-Connolly	GT County Environmental Services																	
Peck	Maritime Museum																	
Rainwater	GT County Environmental Services																	
Restuccia	Tidelands Health																	
Ataalla	Mercom Corporation																	
Maggie	GT County Office of Administration																	
Simmons	Tidelands Community Health																	
Whitehead	G3 Engineering & Surveying																	
Willis	Island Specialties																	
Zheng	City of Georgetown Administration																	

SDG Mapping

Sponsor	1 8:000	2 ===	3	4 800.	5 mm. ©	6 money	7	8	9	10 ====	alda.	8	13 ::::	14 E	15 :	16 minum	17 ************************************
Black River United Way																	
City of GT Office of Admin																	
Coastal Conservation League																	
Coastal media services																	
G3 Engineering																	
GC Environmental Services																	
GC Parks and Recreation	6e1																
GC Planning and Zoning																	
GC Sheriff's Office								-									
Georgetown Public Works																	
Georgetown Public Works																	
Litchfield Books																	
Mercom Corporation																	
The Coastal Observer																	
The Hammock Shops																	
The Litchfield Company																	
The Village Group												()					
Tidelands health																	
Tidelands health																	
WCOG																	





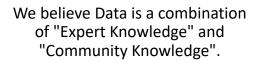
Aligning the SDG'S with our pillars

- Through our strategic planning process we tested 5 components: Family Philanthropy and Future Leadership; Education; Economic Mobility; Culture, Equity and Identity, and Coastal Resilience. We have now added a sixth pillar around Health and Wellbeing.
- Matching them to the corresponding SDG's

- No Poverty
- Quality Education
- Good Health & Wellbeing
- Climate Action
- Decent Work and Economic Growth

Using Data to tell our story







We use the data to provide the framework for storytelling and narrative shaping.



Our goal is to make the data easy to understand and accessible.



We use the data as a tool for grantmakers in making decisions about where and how to invest.

Dashboard aligns CCF's goals to the SDGs, and provides data relevant to each SDG

- Allows for users to target specific organization goals
- Allows for users to target specific SDGs
- Allows for users to target specific counties
- Provides cross-county visual comparisons
- Deep-dive within a county on a specific SDG

CCF data dashboard provides users with a wealth of reliable data

- Includes over 1,000 pieces of data on 10 counties on the South Carolina coast
- Key data from trustworthy sources
 - FEMA
 - US Census
 - KIDS Count
- Organized to allow for ease of communication
 - Maps, graphs, visuals

Dashboard supports internal and external decision-making processes

- Supports decisions being made with reliable external data
- Communicates to stakeholders what external data is valuable to the organization
- Provides data for partners pursuing grant opportunities or conducting other professional work with CCF
- Provides a marker for strategic planning that can later be revisited for evaluation purposes
- Communicates the SDGs as relevant and important to the work of the organization

Dashboard has the potential to be updated and change, reflecting movement of the org

- Can evolve and flex with CCF
- Show change over time on key metrics
- Show change in priorities and areas of focus
- Additional SDGs as needed

Building Accountability and Transparency

- Coastal Community Foundation and dashboard project
- Food Insecurity Project
- Georgetown County dashboard
- New RISE Center

Thank you!

Contact Information:



plmartin@coastal.edu



